Robert J. Huston, Chairman R. B. "Ralph" Marquez, Commissioner John M. Baker, Commissioner Jeffrey A. Saitas, Executive Director



## TEXAS NATURAL RESOURCE CONSERVATION COMMISSION

Protecting Texas by Reducing and Preventing Pollution

September 3, 1999

Mr. William Borchers Oakwood Estates, Inc. 251 South Seguin Street New Braunfels, TX 78130

Re:

EDWARDS AQUIFER, Comal County

PROJECT:

Oakwood Estates, Project number 1298.00, Located approximately south of

SH 337, and north and east of Elmwood Drive, New Braunfels, Texas

TYPE:

Request for Approval of Water Pollution Abatement Plan (WPAP); 30 Texas

Administrative Code (TAC) §213.5(b); Edwards Aquifer Protection Program

#### Dear Mr. Borchers:

The Texas Natural Resource Conservation Commission (TNRCC) has completed its review of the WPAP application for the referenced project that was submitted by Paul Schroeder, P.E. of Alamo Consulting Engineering and Surveying on behalf of Oakwood Estates, Inc. to the San Antonio Regional Office on May 25, 1999. Final review of the WPAP submittal was completed after additional material was received on August 18, 1999, August 26, 1999, and September 1, 1999. The WPAP proposed in the application is in general compliance with 30 TAC § 213.5(b); therefore, approval of the plan is hereby granted subject to applicable state rules and the conditions in this approval letter. This approval expires two (2) years from the date of this approval unless, prior to the expiration date, construction has commenced on the project or an extension of time has been requested.

#### PROJECT DESCRIPTION

The proposed residential project will occupy 102.5 acres with single-family residential units and curbed and paved streets. Project wastewater will be disposed of by conveyance to the Gruene Treatment Plant owned by New Braunfels Utilities. The proposed impervious cover for the development is approximately 44.2 acres (43%). The site is located within the City of New Braunfels, and must conform with applicable codes and requirements of the City of New Braunfels. Mr. William Borchers September 3, 1999 Page 2

#### **GEOLOGY ON SITE**

According to the geologic assessment included with the submittal, fourteen possibly sensitive features discovered on the site include fractured rock zones, closed depressions, solution cavities, and man made disturbances.

The San Antonio Regional Office site inspection of July 12, 1999, revealed two additional geologic features:

- 1. Fractured rock/closed depression 6' x 4' x 1' with infilling of uncompacted organic particles. Assessed as sensitive. Located approximately 150' south of Williams Way (east-west section) and 200' east of Williams Way (north-south section), & 100' northwest of cul-de-sac of Bonnie Bend Road.
- 2. Fractured rock 8' diameter with no infilling. Assessed as sensitive. Located in proposed Hannah Hill Road approximately 480' northeast of intersection with Sydney Bend Road.
- 3. Other geologic features associated with Oakwood Estates Unit 14 sewage collection system (Project #1285) were observed and noted in the site inspection report for that project.

Abundant construction debris was observed on the 4.82 acre tract within the property, located on the northeast side of the 102.5 acre tract.

A second site inspection was conducted on August 11, 1999, with an investigator from the San Antonio Region's Municipal Solid Waste (MSW) program to evaluate site for compliance with 30 TAC Chapter 330. The assessment of the site was that there were minor amounts of MSW, intermixed with abundant recyclable industrial equipment and construction material.

#### **GEOLOGY DOWNGRADIENT OF SITE**

According to the geologic assessment included with the submittal, loose rock in the stream bed could possibly contribute to recharge and therefore be considered sensitive. The rock is thought to be a degraded dam or velocity dissipating feature.

#### PERMANENT POLLUTION ABATEMENT MEASURES

The following measure will be taken to prevent pollution of stormwater originating on-site or upgradient from the project site and potentially flowing across and off the site after construction:

Energy dissipation blocks will be placed as shown on the plan sheet received by the TNRCC on August 26, 1999.

Mr. William Borchers September 3, 1999 Page 3

The measures listed in the table below will be taken to prevent pollutants from entering 14 possibly sensitive geologic or manmade features identified in the geologic assessment while maintaining or enhancing the quantity of water entering the recharge features.

#	Feature #	Feature type	Abatement Measures
1	S-4	Solution Cavity	Filled with gravel and covered with impermeable clay.
2	S-5	Solution Cavity	Filled with gravel and covered with impermeable clay.
3	S-6	Solution Cavity	Filled with gravel and covered with impermeable clay, covered by future street.
4	S-7	Fractured rock	Located in "Out-Tract". No measures proposed.
5	S-8	Fractured rock	Located in "Out-Tract". No measures proposed.
6	S-9	Closed depressions associated with fault	Filled with gravel and covered with impermeable clay, covered by future street.
7	S-10	Manmade (pipe)	Pipe will be cut back to a depth of 1 foot and capped or removed, which is to be determined upon excavation.
8	S-12	Manmade (sewer manhole)	No measures proposed.
9	S-13	Manmade (excavation)	No measures proposed.
10	S-14	Closed depressions	Located within future drainage easement, no measures proposed.
11	S-15	Solution Cavity	Filled with gravel and covered with impermeable clay.
12	S-16	Collapse feature	Located within future drainage easement, no measures proposed.
13	S-17	Manmade (sewer manhole)	No measures proposed.
14	S-18	Manmade (sewer manhole)	No measures proposed.
15	S-20	Fractured rock/closed depression	Platted "no build" easement & owner notification.
16	S-21	Fractured rock	Filled with gravel and covered with impermeable clay, covered by future street.

#### SPECIAL CONDITIONS

- 1. If any potential sensitive features are encountered during construction, a geologist shall evaluate the significance of the features. The evaluation shall include representative photographs and a description of the feature forwarded to the San Antonio office. Construction in the vicinity of the features may only continue with written approval from the TNRCC.
- 2. Placement of hydrocarbon or hazardous substance storage facilities regulated pursuant to 213.5(d) and 213.5(e), requires submittal of all appropriate applications with appropriate fees and must receive prior approval from the TNRCC.
- 3. The temporary and permanent best management practices (BMPs) for the proposed project have been reviewed by the Commission's staff. As presented to the TNRCC, the BMPs were designed by a Texas Licensed Professional Engineer to be in accordance with the requirements of 30 TAC §213.5(b). Therefore, based on the Texas Licensed Professional Engineer's certification of compliance, the planning materials for construction of the proposed pollution abatement measures are hereby approved.
- 4. The solid waste on this site must be disposed of properly at an authorized facility. Copies of disposal records shall be submitted to the San Antonio regional office of the TNRCC within 14 days of disposal.

#### STANDARD CONDITIONS

- 1. During the course of regulated activities related to this project, the applicant or his agent shall comply with all applicable provisions of 30 TAC Chapter 213, Edwards Aquifer. The applicant shall remain responsible for the provisions and conditions of this approval until such responsibility is legally transferred to another person or entity, upon which that person or entity shall assume responsibility for all provisions and conditions of this approval.
- 2. Any modification to the activities described in the referenced WPAP application following the date of approval may require the submittal of a WPAP to amend this approval, including the payment of appropriate fees and all information necessary for its review and approval.
- 3. Prior to commencing any regulated activity, the applicant or his agent must notify the San Antonio Regional Office in writing of the date on which the regulated activity will begin.
- 4. The applicant or his agent shall record this WPAP approval in the county deed records within 30 days of receiving this notice of approval. Proof of deed recordation shall be submitted

Mr. William Borchers September 3, 1999 Page 5

to the San Antonio Regional Office prior to commencing construction. A suggested format that you may use to deed record the approved WPAP is enclosed.

- 5. All contractors conducting regulated activities at the project location shall be provided a copy of this notice of approval. At least one complete copy of the approved WPAP and this notice of approval shall be maintained at the project location until all regulated activities are completed.
- 6. Temporary erosion and sedimentation (E&S) controls, i.e., silt fences, rock berms, stabilized construction entrances, or other controls described in the approved WPAP, must be installed prior to construction and maintained during construction. Temporary E&S controls may be removed when vegetation is established and the construction area is stabilized. If a water quality pond is proposed, it shall be used as a sedimentation basin during construction. The TNRCC may monitor stormwater discharges from the site to evaluate the adequacy of temporary E&S control measures. Additional controls may be necessary if excessive solids are being discharged from the site.
- 7. If any significant recharge feature [sensitive feature] is discovered during construction, all regulated activities near the feature must be suspended immediately. The applicant or his agent must immediately notify the San Antonio Regional Office of the discovery of the feature. Regulated activities near the feature may not proceed until the executive director has reviewed and approved the methods proposed to protect the feature and the aquifer from potential adverse impacts to water quality.
- 8. At project locations where construction is initiated and abandoned, or not completed, the site shall be returned to a condition such that the aquifer is protected from potential contamination.
- 9. Approval of the design of the sewage collection system for this proposed project shall be obtained from the TNRCC prior to commencement of construction of any sewage collection system.
- 10. Any abandoned wells found during construction shall be plugged in accordance with 16 TAC §76 or an equivalent method, as approved by the Executive Director.
  - Any drill holes resulting from core sampling on-site or down-gradient of the site shall be plugged with native soil, from the bottom of the hole to the top of the hole, so as to not allow water or contaminants to enter the subsurface environment.
- Pursuant to §26.136 of the Texas Water Code, any violations of the requirements in 30 TAC §213 may result in administrative penalties.

Mr. William Borchers September 3, 1999 Page 6

Should clarification of this letter be desired or if we may be of any other assistance, please contact John Mauser of our San Antonio Regional office at 210/403-4024. Please reference project number 1298.

Sincerely,

Jeffrey A. Saitas, P.E. Executive Director

Texas Natural Resource Conservation Commission

JAS/JKM/eg

Enclosure: Deed Recordation Affidavit

cc: Paul A. Schroeder PE, ACES
Harry Bennett, City of New Braunfels
Tom Hornseth, Comal County
John Bohuslav, TXDOT
Greg Ellis, Edwards Aquifer Authority

TNRCC Field Operations, Austin

Robert J. Huston, Chairman R. B. "Ralph" Marquez, Commissioner John M. Baker, Commissioner Jeffrey A. Saitas, Executive Director



## TEXAS NATURAL RESOURCE CONSERVATION COMMISSION

Protecting Texas by Reducing and Preventing Pollution

March 9, 2000

RECEIVED

MAR 1 3 2000

**COUNTY ENGINEER** 

Mr. William Borchers Oakwood Estates, Inc. 251 S. Seguin St. New Braunfels, TX 78130

Re:

EDWARDS AQUIFER, Comal County

PROJECT:

Oakwood Estates, Unit 14, Project number: 1285.01

TYPE: Solution Feature/Sensitive Feature; 30 Texas Administrative Code (TAC)

§213.5(f)(2); Edwards Aquifer Protection Program

Dear Mr. Borchers:

The Texas Natural Resource Conservation Commission (TNRCC) received a plan which addresses protection of solution features encountered during construction of the above referenced project. It was submitted on behalf of Oakwood Estates, Inc. by Alamo Consulting Engineering & Surveying, Inc. and received by the San Antonio office on March 2, 2000. Feature locations and assessments are outlined in Table I below. Final review was completed on March 6, 2000.

	TABLE I	•		
Type of Solution Feature	Line	Station	Case*	
Cave	A	0 + 50	3	
Cave	A	0 + 50	3	
Cave	A	0 + 50	2	
Cave	A	0 + 50	2	
Cave	A	6+15	2	
Cave	A	6 + 15	2	
Cave	A	11 + 65 (Lateral)	3	
Cave	A	11 + 65 (Lateral)	3	
Cave	A	12 + 00	3	
* See TABLE II (enclosed)				

REPLY To: REGION 13 • 140 HEIMER RD., STE. 360 • SAN ANTONIO, TEXAS 78232-5042 • 210/490-3096 • FAX 210/545-4329

Mr. William Borchers March 9, 2000 Page 2

The San Antonio office did conduct a site investigation on March 6, 2000. The field investigator agrees with the case assessment. Based on the information provided, and it's certification by Paul Schroeder, P.E., your protection plan is approved with the following conditions:

- 1. The location of the solution feature shall be shown on the "as-built" plans.
- 2. Any concrete or concrete encasement shall meet or exceed New Bruanfels Utilities (NBU) specifications for minimum thickness and compression strength.

Should clarification of this letter be desired or if we may be of any other assistance, please contact Anne Marie Callery of our San Antonio Regional office at 210/403-4075. Please reference project number 1285.01.

Sincerely,

Bobby D. Caldwell

Water Program Manager San Antonio Regional Office

Texas Natural Resource Conservation Commission

BDC/amc

Enclosure: Table II (Minimum Standards for Closing Solution Features in Sewer Line Trenches)

cc: Paul Schroeder, P.E., Alamo Consulting Engineering & Surveying, Inc.

Greg Ellis, Edwards Aquifer Authority

Tom Hornseth, Comal County

Harry Bennett, City of New Braunfels Mike Shands, City of New Braunfels TNRCC Field Operations, Austin

#### TABLE II

# EDWARDS AQUIFER PROTECTION PROGRAM - TNRCC Minimum Protective Standards for Sewer Line and Storm Sewer Trenches (form Edwards Agrifor Guidanas Document 96,004, Effective 9/11/09)

(from Edwards Aquifer Guidance Document 96.004, Effective 8/11/98)

Case	Description	Concern	Treatment	Notification/Approval
1	Sensitive feature is less than or equal to six (6) inches in all directions and is located above the embedment of the pipe. All rock within and surrounding the feature is sound.	Not environ- mental nor pipe integrity	No abatement required.	None required.
2	Sensitive feature is either larger than six (6) inches in at least one direction or is located within the level of the pipe embedment. No portion of the sensitive feature may intersect the plane of trench floor. All rock within and surrounding the feature is sound.	Environmental	The sensitive feature shall be filled with concrete. Gravel to "fist sized" rock or sacks of gravel may be placed in feature prior to placement of the concrete as long as a minimum of eighteen (18) inches of concrete is used to close the feature. minimum).	Requires notification and prior written approval from TNRCC.
3	Sensitive feature intersects the plane of the trench floor is less than four (4) feet in any direction. All rock within and surrounding the feature is sound.	Environmental	Sensitive feature shall be filled with concrete. Gravel to "fist sized" rock or sacks of gravel may be placed in feature prior to placement of concrete at least eighteen (18) inches of concrete is used to close the feature. The sewer line or storm sewer lines shall be concrete encased for width of the sensitive feature plus a minimum of five (5) feet on either end. The encasement shall provide a minimum of six (6) inches of concrete on all sides of the pipe and shall have a compression strength of at least two thousand five hundred (2,500) psi (28-day strength). The concrete may be steel reinforced.	Requires notification and prior written approval from TNRCC.
4	Sensitive feature intersects the plane of the trench floor and any opening in trench floor is greater than four (4) feet in any direction or the trench floor is unstable.	Environmental & Structural	Requires an engineered resolution at least as protective as Case 3 above. Additional protective measures, including rerouting of line, may be required.	Requires notification and prior written approval from TNRCC.

All plans submitted to the TNRCC regional office shall have a signed and dated seal of a Texas licensed Professional Engineer. All plans will be reviewed on a case-by-case basis and additional protective measures or additional information may be required.

Robert J. Huston, Chairman R. B. "Ralph" Marquez, Commissioner John M. Baker, Commissioner Jeffrey A. Saitas, Executive Director



#### TEXAS NATURAL RESOURCE CONSERVATION COMMISSION

Protecting Texas by Reducing and Preventing Pollution

March 9, 2000

RECEIVED

MAR 1 3 2000

COUNTY ENGINEER

Mr. William Borchers Oakwood Estates, Inc. 251 S. Seguin St. New Braunfels, TX 78130

Re:

EDWARDS AQUIFER, Comal County

PROJECT:

Oakwood Estates, Unit 14, Project number: 1285.02

TYPE:

Solution Feature/Sensitive Feature; 30 Texas Administrative Code (TAC)

§213.5(f)(2); Edwards Aquifer Protection Program

#### Dear Mr. Borchers:

The Texas Natural Resource Conservation Commission (TNRCC) received a plan which addresses protection of solution features encountered during construction of the above referenced project. It was submitted on behalf of Oakwood Estates, Inc. by Alamo Consulting Engineering & Surveying, Inc. and received by the San Antonio office on March 7, 2000. Feature locations and assessments are outlined in Table I below. Final review was completed on March 7, 2000.

	TABLE I		
Type of Solution Feature	Line	Station	Case*
Cave	A	0 + 50	3
Cave	A	6 + 35 (Lateral)	4
* See TABLE II (enclosed)	•		

The San Antonio office did conduct a site investigation on March 6, 2000. The field investigator agrees with the case assessment. The plan submitted by Paul Schroeder, P.E. has been reviewed and was found to conform to the treatment outlined for this case in Table II (enclosure).

Mr. William Borchers March 9, 2000 Page 2

The engineered resolution submitted for this situation include the following protective measures:

1. See enclosed closure plan

Based on the information provided, and it's certification by Paul Schroeder, P.E., your protection plan is approved with the following conditions:

- 1. The location of the solution feature shall be shown on the "as-built" plans.
- 2. Any concrete or concrete encasement shall meet or exceed New Braunfels Utilities (NBU) specifications for minimum thickness and compression strength.
- 3. Any steel reinforced concrete shall be with #4 Rebar, placed as shown on your plan.

Should clarification of this letter be desired or if we may be of any other assistance, please contact Anne Marie Callery of our San Antonio Regional office at 210/403-4075. Please reference project number 1285.02.

Sincerely,

Bobby D. Caldwell Water Program Manager

San Antonio Regional Office

Texas Natural Resource Conservation Commission

BDC/AMC/eg

Enclosure: Table II (Minimum Standards for Closing Solution Features in Sewer Line Trenches)

Cave Closure Plan

cc: Paul Schroeder, P.E., Alamo Consulting Engineering & Surveying, Inc.

Greg Ellis, Edwards Aquifer Authority

Tom Hornseth, Comal County

Harry Bennett, City of New Braunfels Mike Shands, City of New Braunfels TNRCC Field Operations, Austin

#### TABLE II

# EDWARDS AQUIFER PROTECTION PROGRAM - TNRCC Minimum Protective Standards for Sewer Line and Storm Sewer Trenches (from Edwards Aquifer Guidance Document 96.004, Effective 8/11/98)

Case	Description	Concern	Treatment	Notification/Approval
1	Sensitive feature is less than or equal to six (6) inches in all directions and is located above the embedment of the pipe. All rock within and surrounding the feature is sound.	Not environ- mental nor pipe integrity	No abatement required.	None required.
2	Sensitive feature is either larger than six (6) inches in at least one direction or is located within the level of the pipe embedment. No portion of the sensitive feature may intersect the plane of trench floor. All rock within and surrounding the feature is sound.	Environmental	The sensitive feature shall be filled with concrete. Gravel to "fist sized" rock or sacks of gravel may be placed in feature prior to placement of the concrete as long as a minimum of eighteen (18) inches of concrete is used to close the feature. minimum).	Requires notification and prior written approval from TNRCC.
3	Sensitive feature intersects the plane of the trench floor is less than four (4) feet in any direction. All rock within and surrounding the feature is sound.	Environmental	Sensitive feature shall be filled with concrete. Gravel to "fist sized" rock or sacks of gravel may be placed in feature prior to placement of concrete at least eighteen (18) inches of concrete is used to close the feature. The sewer line or storm sewer lines shall be concrete encased for width of the sensitive feature plus a minimum of five (5) feet on either end. The encasement shall provide a minimum of six (6) inches of concrete on all sides of the pipe and shall have a compression strength of at least two thousand five hundred (2,500) psi (28-day strength). The concrete may be steel reinforced.	Requires notification and prior written approval from TNRCC.
4	Sensitive feature intersects the plane of the trench floor and any opening in trench floor is greater than four (4) feet in any direction or the trench floor is unstable.	Environmental & Structural	Requires an engineered resolution at least as protective as Case 3 above. Additional protective measures, including rerouting of line, may be required.	Requires notification and prior written approval from TNRCC.

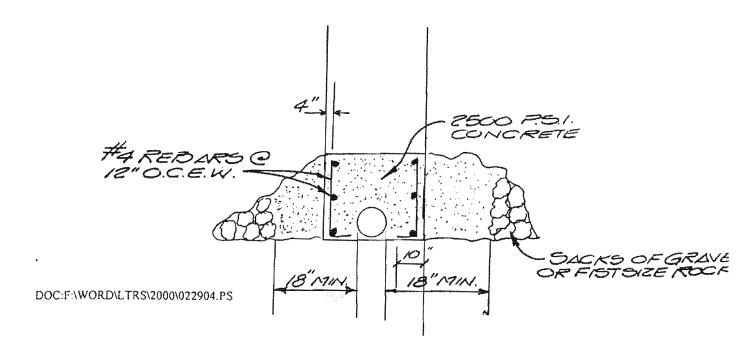
All plans submitted to the TNRCC regional office shall have a signed and dated seal of a Texas licensed Professional Engineer. All plans will be reviewed on a case-by-case basis and additional protective measures or additional information may be required.

#### **ATTACHMENT 3**

#### **Proposed Protection Measures**

Feature A1-5 located at 0+50 on line "A" shall be filled with flowable fill concrete.

Feature A2-3 will require concrete encasement as shown below for a distance of five (5') feet either side of the feature.







#### ALAMO CONSULTING ENGINEERING & SURVEYING, INC.

140 HEIMER RD., SUITE 617

SAN ANTONIO, TX 78232

PECFIVED

PHONE: (210) 828-0691 FAX NO.: (210) 824-3055

MAR 9 2000

COUNTY ENGINEER

March 6, 2000

Ms. Ann Marie Callery T.N.R.C.C. 140 Heimer Road, Suite 360 San Antonio, TX 78232

RE: Oakwood Estates Unit 14, S.C.S.

Dear Ms. Callery:

Please find attached the Solution Feature Discovery Notification Form and required attachments. These are supplemental to the March 1, 2000 submittal, based on field observation this date. Your speedy attention to this matter would be greatly appreciated.

If additional information on this subject is required, please contact this office.

Sincerely,

ALAMO CONSULTING ENGINEERING

& SURVEYING, INC

Paul A. Schroeder, P.E., R.P.L.S.

PAUL A. SCHROEDER

57564

CSTATE OF TEATS

PAUL A. SCHROEDER

STORAGE

STOR



CC:

Mr. William Borchers, Oakwood Estates, Inc.-with attachments

Mr. Troy Hargroder, DuMor - with attachments

Mr. S. Craig Holmig, Holmig Engineering & Surveying - with attachments Mr. Jeff Neathery, Neathery Environmental Services - with attachments

Job File No. 87500.00

## SOLUTION FEATURE DISCOVERY NOTIFICATION FORM EDWARDS AQUIFER PROTECTION PROGRAM

For Regulated Activities on the Edwards Aquifer Recharge Zone and Transition Zone and Relating to 30 TAC 213.5(f)(2) Effective June 1, 1999

When reporting a solution feature encountered during construction activities please provide the following information:

Project Name:	DAKWOOD ESTATES U-14	Project ID #:	
Project Type:	WPAP SCS UST AST	Approval Date:	WPAP-9/3/99 SCS-7/30/9
Project Location:	LOOP 337, APPROX 1 1/4 MILES N.E. OF HWY 46 NEW BRAUNFELS, TEXAS	Approval Dates/ID#'s of any Modifications:	
Date Feature(s) Discovered:	MARCH 6, 2000	Date TNRCC Notified:	3/6/00
Holder of Approved Plan:	MR. WILLIAM BORCHERS DAKWOOD ESTATES, INC.	Solution Feature Plan Submitted By:	PAUL A. SCHROEDER P.E., R.P.L.S.
Contact:	MR. WILLIAM BORCHERS	Title:	DIRECTOR OF ENG.
Title:		Company:	
Mailing Address:	251 S. SEGUIN ST. NEW BRAUNFELS, TX 78130	Mailing Address:	140 HEIMER, STE. 617 SAN ANTONIO, TX 78232
Phone:	(830)609-0918	Phone:	(210)828-0691
Fax:	(830)625-8045	Fax:	(210)824-3055

Feature No.	Feature Dimensions	Location of Feature (Reference features related to a SCS by Line and Station)	Case*/ Sensitivity**
A1-5	8" x 1'	Line A Sta. 0+50	3/s
A1-5 A2-3	2'x2'x10'	Line A Sta. 6+35 (Lateral)	4/S

<sup>\*</sup> per TNRCC Guidance Document 96.004

- 1. Plan, profile, cross section sketches, and photos for each feature are found as ATTACHMENT 1.
- 2. Geologic Assessment Table (if applicable) is found as ATTACHMENT 2.

Printed name: PAUL A. SCHROEDER, P.E., R.P.L.S.

<sup>\*\*</sup> per Geologic Assessment Table

## **ATTACHMENT 1**

Plan, Profile, Cross Sections and Sketches (4 pages)
No Photo available

# **EAPP - Solution Cavity Form**

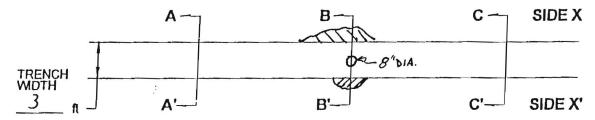
L'Sewage Collection System

_,		, .			
	Other			 	

PROJECT: \_\_ Oakwood Estates UNIT-14

DATE OF FIND: 1/11/00 DATE TNRCC NOTIFIED: \_\_\_\_\_

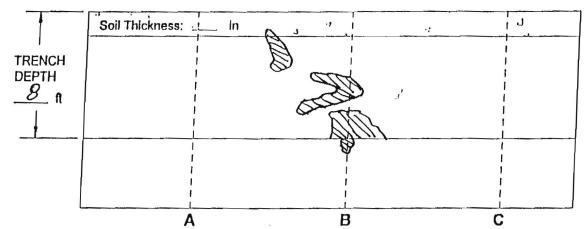
## Plan View:



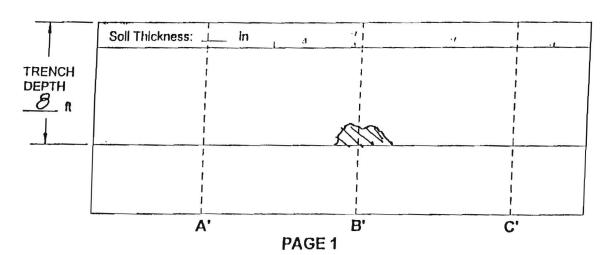
0 , 50

Downgradlent POROSITY ZONE Upgradient

## Profile (Side X): North Wall



# Profile (Side X'): South Wall



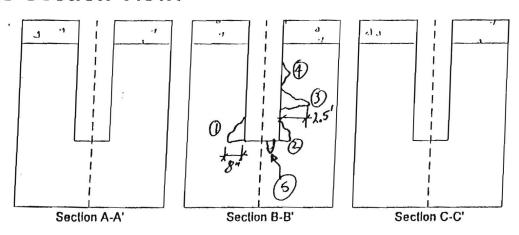
Frytures 1->4 (A1)

# Sewage Collection System Solution Cavity Form TNRCC - EAPP

#### Notes:

- Include dimensioning Include illustrative pictures
- for complex features ·Attach additional pages if necessary.
- ·Identify case of feature (EAGD 96.004)

## **Cross-Section View:**



Line	Station	Feature	Case	Sensitivity
A	0+50	A1-1	3	pessible sensifi
		A1-2	3	P-sorble Soril
		A1-3	2	not soution
		AI-4	1	nt scitic
Added 3/6/00	8	A1-5	3	Smitive

Notes:	
<u> </u>	
Jeffrey S. Neathery	
Printed Name of Geologist	
	3/1/00
ignature of Geologist	Dale

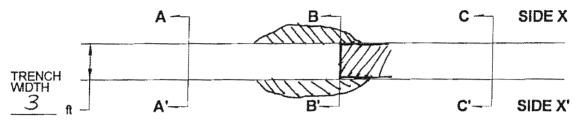
# **EAPP - Solution Cavity Form**

- ☐ Water Line
- ☐ Other

PROJECT: Ogkwood Estates Unit-14

3-6-00 DATE THRCC NOTIFIED: 3-6-00 DATE OF FIND: \_\_\_

#### Plan View:

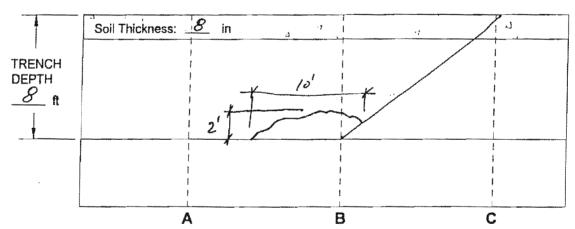


LINE: \_\_\_\_ STATION \_

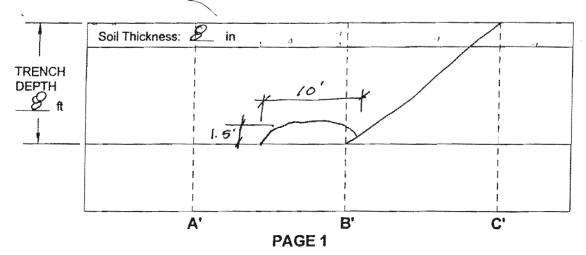
6 + 35 (Laterul)

POROSITY ZONE \_\_\_\_\_ Upgradient

## Profile (Side X):



## Profile (Side X'):



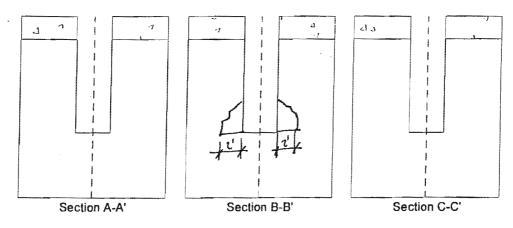
# Sewage Collection System Solution Cavity Form TNRCC - EAPP

#### Notes:

·Include dimensioning Include illustrative pictures for complex features ·Attach additional pages if necessary. Identify case of feature

(EAGD 96.004)

#### **Cross-Section View:**



Line	Station	Feature	Case	Sensitivity
A	6+35 Late	m1 A2-3	<b>#</b> 4	Sensitive
			٠.	
		<u> </u>		

Notes:	
· · · · · · · · · · · · · · · · · · ·	
Paul A. Schrogden	
Paul A. Schrogden Printed Name of Geologist Engr. Vaula Shim	3/6/00
Signature of <del>Geologist</del> Eng.	Date

#### **ATTACHMENT 2**

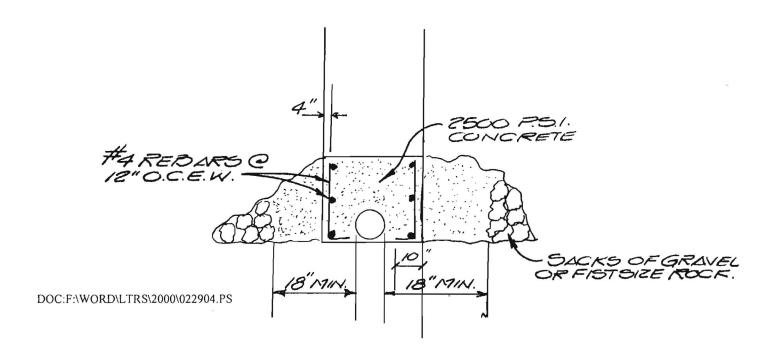
**Geologic Assessment Table (Not Applicable)** 

#### **ATTACHMENT 3**

#### **Proposed Protection Measures**

Feature A1-5 located at 0+50 on line "A" shall be filled with flowable fill concrete.

Feature A2-3 will require concrete encasement as shown below for a distance of five (5') feet either side of the feature.







RECRIVED

## ALAMO CONSULTING ENGINEERING & SURVEYING, INC.

140 HEIMER RD., SUITE 617

SAN ANTONIO, TX 78232 1 0 NIC

PHONE: (210) 828-0691 FAX NO.: (210) 824-3055

RECEIVED

MAR

9 2000

March 1, 2000

**COUNTY ENGINEER** 

Ms. Ann Marie Callery T.N.R.C.C. 140 Heimer Road, Suite 360 San Antonio, TX 78232

RE: Oakwood Estates Unit 14, S.C.S.

Dear Ms. Callery:

Please find attached the Solution Feature Discovery Notification Form and required attachments. This replaces the submittal of February 29, 2000. Your speedy attention to this matter would be greatly appreciated.

If additional information on this subject is required, please contact this office.

Sincerely,

ALAMO CONSULTING ENGINEERING

& SURVEYING, INC.

Paul A. Schroeder, P.E., R.P.L.S.

PAUL A SCHROEDER

57564

C/STERE

ONAL EN

CC:

Mr. William Borchers, Oakwood Estates, Inc.-with attachments

Mr. Troy Hargroder, DuMor - with attachments

Mr. S. Craig Holmig, Holmig Engineering & Surveying - with attachments Mr. Jeff Neathery, Neathery Environmental Services - with attachments

Job File No. 87500.00

# SOLUTION FEATURE DISCOVERY NOTIFICATION FORM EDWARDS AQUIFER PROTECTION PROGRAM

For Regulated Activities on the Edwards Aquifer Recharge Zone and Transition Zone and Relating to 30 TAC 213.5(f)(2) Effective June 1, 1999

When reporting a solution feature encountered during construction activities please provide the following information:

Project Name:	OAKWOOD ESTATES U-14	Project ID #:	
Project Type:	WPAP SCS UST AST	Approval Date:	WPAP-9/3/99 SCS-7/30/9
Project Location:	LOOP 337, APPROX 1 1/4 MILES N.E. OF HWY 46 NEW BRAUNFELS, TX	Approval Dates/ID#'s of any Modifications:	·
5 4 5 4 4 4	JANUARY 11, 2000	Date TNRCC Notified:	
	MR. WILLIAM BORCHERS OAKWOOD ESTATES, INC.	Solution Feature Plan Submitted By:	PAUL A. SCHROEDER, P.E., R.P.L.S.
Contact:	MR. WILLIAM BORCHERS	Title:	DIRECTOR OF ENG.
Title:		Company:	ALAMO CONSULTING ENG. & SURVEYING, INC.
	251 S. SEGUIN ST. NEW BRAUNFELS, TX 78130	Mailing Address:	140 HEIMER, STE. 617 SAN ANTONIO, TX 78232
Phone:	(830)609-0918	Phone:	(210)828-0691
Fax:	(830)625-8045	Fax:	(210)824-3055

Feature No.	Feature Dimensions	Location of Feature (Reference features related to a SCS by Line and Station)	Case*/ Sensitivity**
A1	8" to 2.5'	Line A Sta. 0+50	2&3/PS/NS
A2	2'x2'x13'	Line A Sta. 6+15	2/NS
А3	8"x2'x7'	Line A Sta. 11+65 (Lateral)	3/PS
A 4	8"x3'	Line A Sta. 12+00	3/s

<sup>\*</sup>per TNRCC Guidance Document 96.004 S=Sensitive, NS=Not Sensitive, PS=Possibly Sensitive \*\*per Geologic Assessment Table

- 1. Plan, profile, cross section sketches, and photos for each feature are found as ATTACHMENT 1.
- 2. Geologic Assessment Table (if applicable) is found as ATTACHMENT 2.
- 3. Drawings and narrative descriptions of the proposed protection measures are found as ATTACHMENT 3.

If the discovery is related to a sewage collection system, a Texas Registered Professional Engineer is required to submit the protection plan.

4. Submitted by:

PAUL A. SCHROEDER, P.E., R.P.L.S.

Printed name:

PAUL A. SCHROL

1, 2000

ACES JOB NO. 87500

## **ATTACHMENT 1**

Plan, Profile, Cross Sections, Sketches and Photos (8 pages)

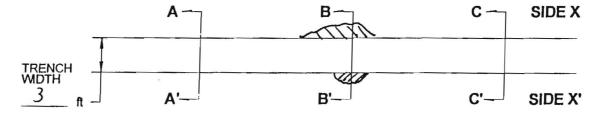
# **EAPP - Solution Cavity Form**

- Sewage Collection System
- ☐ Water Line
- Other \_\_\_\_\_

PROJECT: \_\_ Oakwood Estates

DATE OF FIND: \_\_\_\_\_\_\_\_\_ DATE TNRCC NOTIFIED: \_\_\_

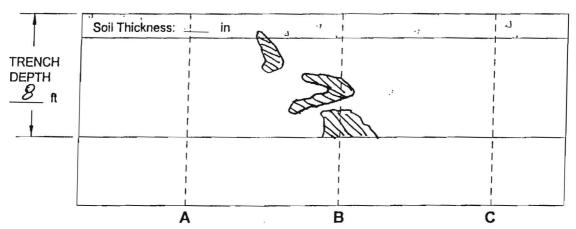
## Plan View:



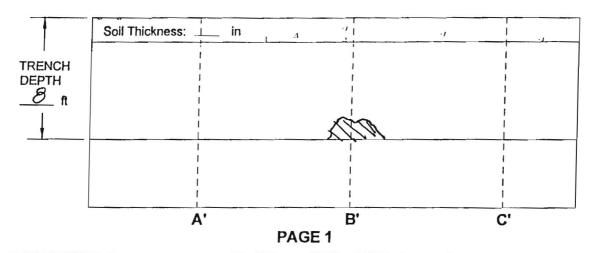
LINE: A STATION \_\_\_\_ + \_\_\_ O + 50 \_\_\_\_ + \_\_\_

Downgradient POROSITY ZONE Upgradient

## Profile (Side X): North Wall



## Profile (Side X'): South Wall



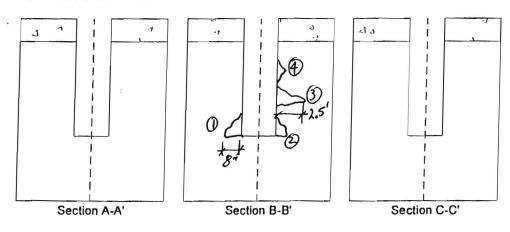
## **Sewage Collection System**

Solution Cavity Form TNRCC - EAPP

#### Notes:


- Include dimensioning
- ·Include illustrative pictures for complex features
- Attach additional pages if necessary.
- Identify case of feature (EAGD 96.004)

## **Cross-Section View:**




Line	Station	Feature	Case	Sensitivity
A	0+50	A1-1	3	pessible sensite
		A1-2	3	P-ssible Soul
		A1-3	, 2	not scriptur
		A1-4	2	not scritica
,				

Notes:	
Jeffrey S. Neathery	
Printed Name of Geologist	3/1/00
Signature of Geologist	Date



Photograph 7: A view of the feature on Line A (south wall).



Photograph 8: A view into the feature on Line & (south wall).

Neathery Environmental Services 900 NE Loop 410, Suite D-315 San Antonio, Texas 78209

**PHOTOGRAPHS** 

Oakwood Estates Subdivision New Braunfels, Texas Project No: 99-017

Appendix A (cont)

# **EAPP - Solution Cavity Form**

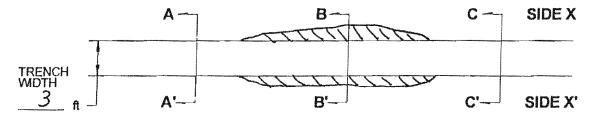
Sewage Collection System

☐ Water Line ☐ Other \_\_\_\_

PROJECT: Oakwood Estates Unit-14

DATE OF FIND: 1/11/00 DATE TNRCC NOTIFIED: \_\_\_\_\_

#### **Plan View:**



LINE: A STATION \_\_\_\_ + \_\_\_\_

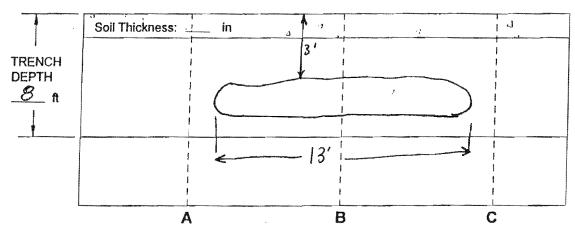
6 + 15 +

Downgradient

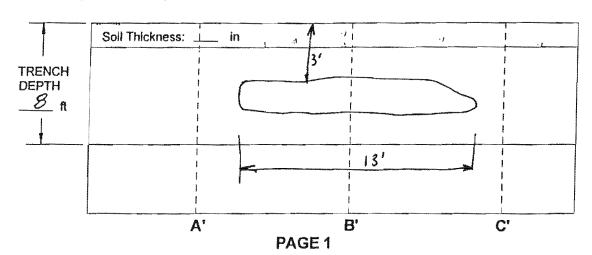
\_\_\_ POROSITY ZONE \_\_\_\_

Upgradient

## Profile (Side X):



## Profile (Side X'):

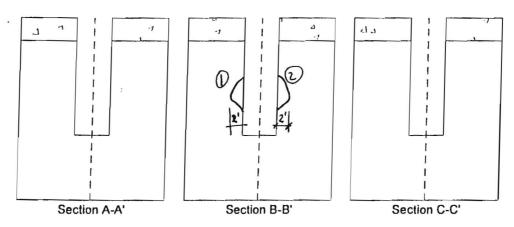


# Sewage Collection System Solution Cavity Form TNRCC - EAPP

#### Notes:


- Include dimensioning
- ·Include illustrative pictures for complex features
- Attach additional pages if necessary.
- Identify case of feature (EAGD 96.004)

## **Cross-Section View:**




Line	Station	Feature	Case	Sensitivity
Α	6+15	A2-1	2	not sensitue
		A2-2	2	not sentia
			,	

Notes:	
Jeffrey S. Neathery	_
Printed Name of Geologist	3/1/00
Signature of Geologist	Date



Photograph 3: A view of the feature on Line A at 6+15.



Photograph 4: view of the feature on Line A at 6+15 (opposite wall)

Neathery
Environmental
Services
900 NE Loop 410, Suite D-315
San Antonio, Texas 78209

#### **PHOTOGRAPHS**

Oakwood Estates Subdivision New Braunfels, Texas Project No: 99-017

Appendix A (cont)

## **EAPP - Solution Cavity Form**

- ☐ Sewage Collection System ☐ Water Line

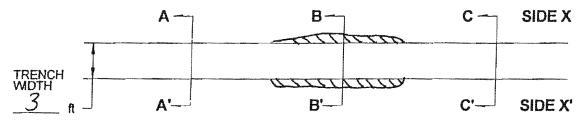
☐ Other

PROJECT: Oakwood Estates Unit-14

DATE OF FIND: \_

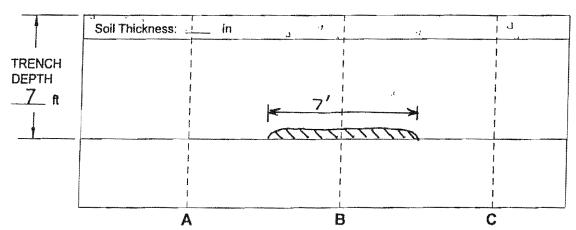
1/11/00 DATE TNRCC NOTIFIED:

#### Plan View:

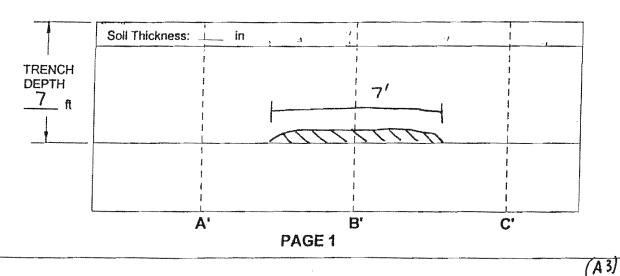


POROSITY ZONE \_\_\_\_\_

## Profile (Side X):



## Profile (Side X'):



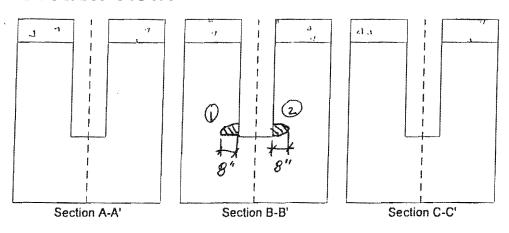
## **Sewage Collection System**

Solution Cavity Form TNRCC - EAPP

#### Notes:


- Include dimensioning
   Include illustrative pictures
   for complex features
   Attach additional pages if
   necessary.
  Identify case of feature
- Identify case of feature (EAGD 96.004)

## **Cross-Section View:**




Line	Station	Feature	Case	Sensitivity
A(Lateral)	11+65	A3-1	3	possibly socitu
		A3-2	3	possibly swit
			2	
`			Annual Control of the	

Notes:	
######################################	and the second s
Jeffrey S. Neathery	
Printed Name of Geologist	3/1/00
Signature of Geologist	Date



Photograph 5: A view of the feature on a lateral off Line A at 11+65.



Photograph 6: A view into the feature on Line A (north wall).

Neathery Environmental Services 900 NE Loop 410, Suite D-315 San Antonio, Texas 78209 **PHOTOGRAPHS** 

Oakwood Estates Subdivision New Braunfels, Texas Project No: 99-017

Appendix A (cont)

# **EAPP - Solution Cavity Form**

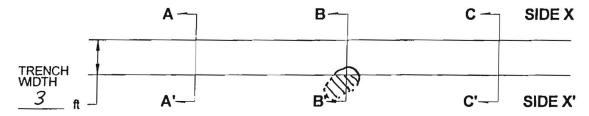
☐ Water Line

Other \_\_\_\_\_

PROJECT: Oakwood Estates Unit-14

DATE OF FIND: 1/11/00 DATE TNRCC NOTIFIED: \_\_\_\_\_

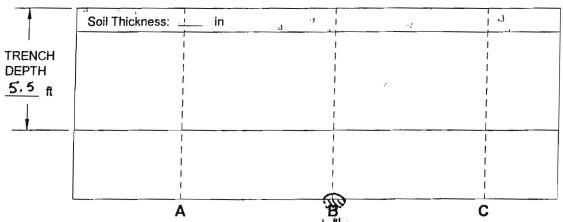
### Plan View:



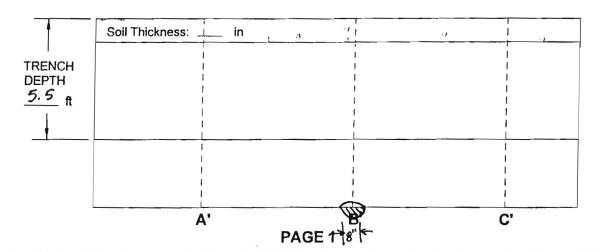
LINE: A STATION + 12 + 00 +

Downgradient POROSITY ZONE Upgradient

## Profile (Side X):



## Profile (Side X'):



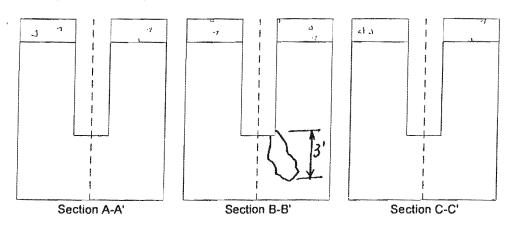
## **Sewage Collection System**

Solution Cavity Form TNRCC - EAPP

#### Notes:


- Include dimensioning
- Include illustrative pictures for complex features
- Attach additional pages if necessary.
- Identify case of feature (EAGD 96.004)

## **Cross-Section View:**

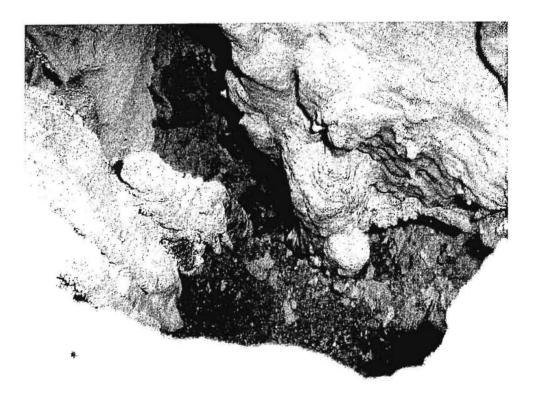


Line	Station	Feature	Feature Case	
BA	12+00	A4-1	3 5	
,				

Notes:	
1.00	
Jeffrey S. Neuthery Printed Name of Geologist,	
448NZ	3/1/00
Signature of Geologist	Date



Photograph 1: A view of the feature on Line A.



Photograph 2: A view into the feature.

Neathery Environmental Services 900 NE Loop 410, Suite D-315 San Antonio, Texas 78209

#### **PHOTOGRAPHS**

Oakwood Estates Subdivision New Braunfels, Texas

Project No: 99-017

Appendix A

## ATTACHMENT 2

**Geologic Assessment Table (Not Applicable)** 

#### **ATTACHMENT 3**

#### **Proposed Protection Measures**

Features A1-1 and A1-2 shall be filled with flowable fill concrete. This shall be done by encasing the entire sanitary sewer line in flowable fill for a length of five (5) foot before to five (5) foot after the feature for a total length of 17'. The depth shall equal 4" above the feature or the pipe, which ever is greater. After placement of flowable fill, the remainder of the features (A1-3 and A1-4) shall be filled with washed gravel as the remainder of the trench is filled by standard backfill materials.

Features A2-1 and A2-2 located on line "A" at station 6+15 are located above the proposed sanitary sewer line. The features shall be filled with washed gravel after the sanitary sewer line is placed and initial backfill covers the pipe. Due to the height from the trench floor and length of the features, the contractor shall place gravel in the features as fill is placed to the same height within the trench.

Features A3-1 and A3-2 located on line "A" at station 11+65 shall be filled with flowable fill concrete. This shall be done by encasing the entire sanitary sewer line in flowable fill for a length of five (5) foot before to five (5) foot after the feature for a total length of 17. The depth shall equal 4" above the feature or the pipe, which ever is greater.

Feature A4-1 located on line "A" shall be filled with flowable fill concrete.

Robert J. Huston, Chairman R. B. "Ralph" Marquez. Commissioner Kathleen Hartnett White. Commissioner Jeffrey A. Saitas, Executive Director



#### TEXAS NATURAL RESOURCE CONSERVATION COMMISSION

Protecting Texas by Reducing and Preventing Pollution

February 7, 2002

Mr. William H. Borchers Oakwood Estates I, L.L.C. 251 S. Seguin New Braunfels, TX 78130

Re:

EDWARDS AQUIFER, Comal County

PROJECT:

Oakwood Estates, Unit 15, Project number: 1703.01

TYPE:

Solution Feature/Sensitive Feature; 30 Texas Administrative Code (TAC)

§213.5(f)(2); Edwards Aquifer Protection Program

#### Dear Mr. Borchers:

The Texas Natural Resource Conservation Commission (TNRCC) received a plan which addresses protection of solution features encountered during construction of the above referenced project. It was submitted on behalf of Oakwood Estates I, L.L.C., Inc. by Brian Merriman, P.E. of S. Craig Hollmig, Inc. and received by the San Antonio office on January 29, 2002. Feature locations and assessments are outlined in Table I below. Final review was completed on February 4, 2002.

TABLE I			
Type of Solution Feature	Line	Station	Case*
Solution Cavity	Lateral on Line B	0+80	4
* See TABLE II (enclosed)			

The San Antonio office did conduct a site investigation on January 18, 2002. The field investigator agrees with the case assessment. The plan submitted by Brian Merriman, P.E. has been reviewed and was found to conform to the treatment outlined for this case in Table II (enclosure).

Mr. William H. Borchers February 7, 2002 Page 2

Based in the information provided, and it's certification by Brian Merriman, P.E., your protection plan is approved with the following conditions:

- 1. The location of the solution feature shall be shown on the "as-built" plans.
- 2. Any concrete or concrete encasement shall meet or exceed New Braunfels Utilities (NBU) specifications for minimum thickness and compression strength.

Should clarification of this letter be desired or if we may be of any other assistance, please contact Robert R. Villarreal, II of our San Antonio Regional office at 210/403-4073. Please reference project number 1703.01

Sincerely,

Bobby D. Caldwell

Water Section Manager

San Antonio Regional Office

BDC/RRV/eg

Enclosures: Table II (Minimum Standards for Closing Solution Features in Sewer Line Trenches)

Cave Closure Plan

Ladwell

cc: Mr. Brian Merriman, P.E., S. Craig Hollmig, Inc.

Mr. Michael Short, P.E., City of New Braunfels

Mr. Tom Hornseth, Comal County

Mr. Greg Ellis, Edwards Aquifer Authority

TNRCC Field Operations

#### TABLE II

# EDWARDS AQUIFER PROTECTION PROGRAM - TNRCC Minimum Protective Standards for Sewer Line and Storm Sewer Trenches (from Edwards Aquifer Guidance Document 96.004, Effective 8/11/98)

	(Holli Edv		T T T T T T T T T T T T T T T T T T T	
Cas e	Description	Concern	Treatment	Notification/Approva
T	Sensitive feature is less than or equal to six (6) inches in all directions and is located above the embedment of the pipe. All rock within and surrounding the feature is sound.	Not environ- mental nor pipe integrity	No abatement required.	None required.
2	Sensitive feature is either larger than six (6) inches in at least one direction or is located within the level of the pipe embedment. No portion of the sensitive feature may intersect the plane of trench floor. All rock within and surrounding the feature is sound.	Environmental	The sensitive feature shall be filled with concrete. Gravel to "fist sized" rock or sacks of gravel may be placed in feature prior to placement of the concrete as long as a minimum of eighteen (18) inches of concrete is used to close the feature. minimum).	Requires notification and prior written approval from TNRCC.
.3	Sensitive feature intersects the plane of the trench floor is less than four (4) feet in any direction. All rock within and surrounding the feature is sound.	Environmental	Sensitive feature shall be filled with concrete. Gravel to "fist sized" rock or sacks of gravel may be placed in feature prior to placement of concrete at least eighteen (18) inches of concrete is used to close the feature. The sewer line or storm sewer lines shall be concrete encased for width of the sensitive feature plus a minimum of five (5) feet on either end. The encasement shall provide a minimum of six (6) inches of concrete on all sides of the pipe and shall have a compression strength of at least two thousand five hundred (2,500) psi (28-day strength). The concrete may be steel reinforced.	Requires notification and prior written approval from TNRCC.
4	Sensitive feature intersects the plane of the trench floor and any opening in trench floor is greater than four (4) feet in any direction or the trench floor is unstable.	Environmental & Structural	Requires an engineered resolution at least as protective as Case 3 above. Additional protective measures, including rerouting of line, may be required.	Requires notification and prior written approval from TNRCC.

All plans submitted to the TNRCC regional office shall have a signed and dated seal of a Texas licensed Professional Engineer. All plans will be reviewed on a case-by-case basis and additional protective measures or additional information may be required

		-